

ILIGAN CITY

Lanao Del Norte

LOT PROPOSAL FOR SOLAR COMPANY

INCORPORATED

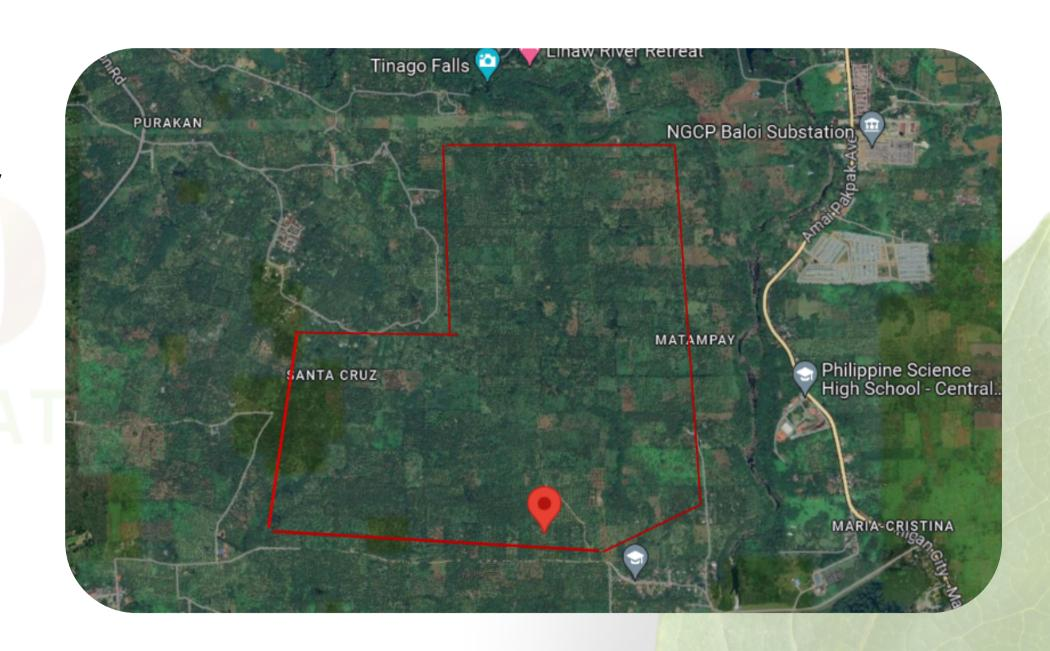






Around 300 Hectares of Land

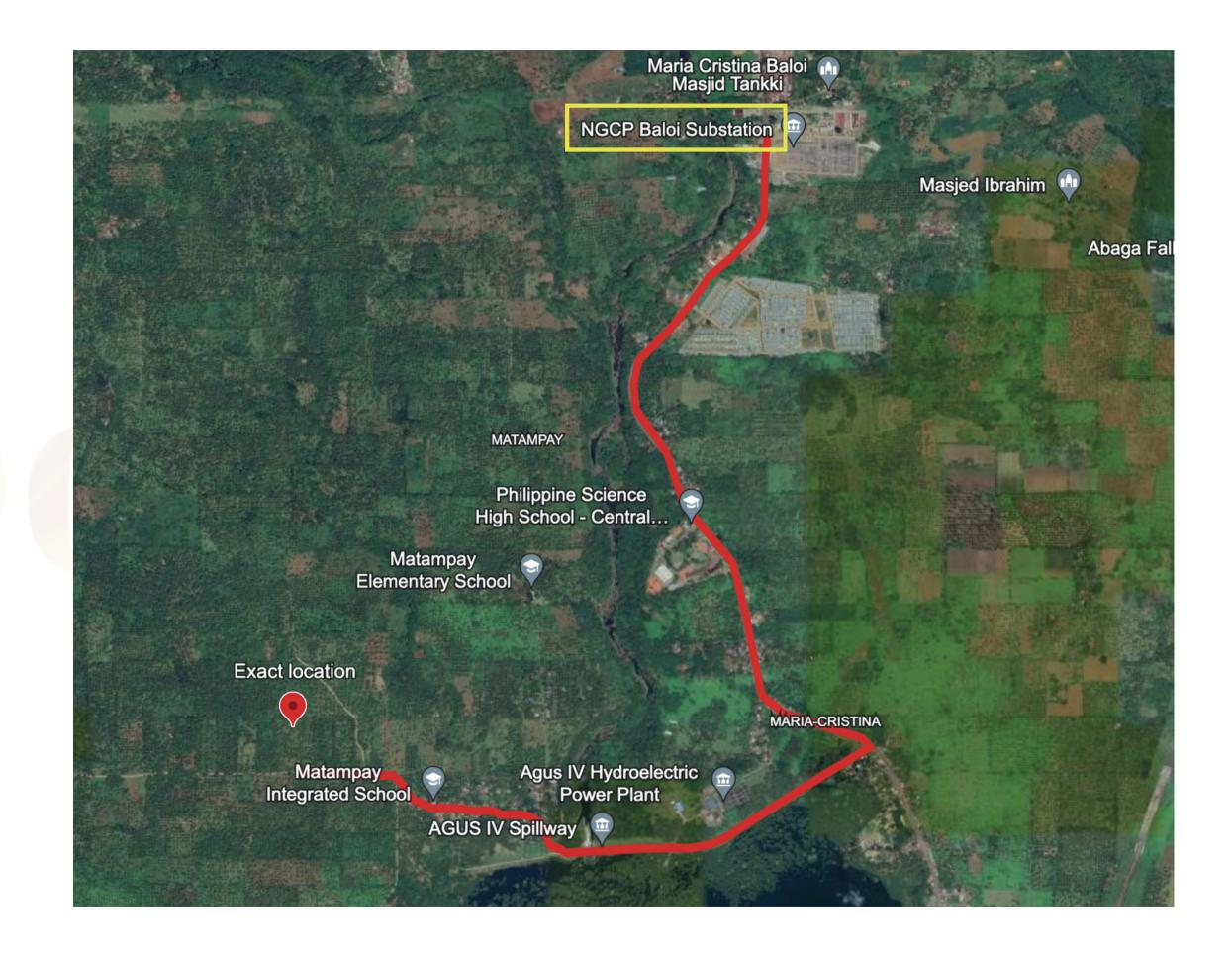
- Consists of Clean Title, Tax Declaration, and Tax clearance
- consist of 3 barangay (Barangay Matmpay 1, and Matampay 2 and Robocon)
- The lot has a cemented road.
- > 95-99% flat terrain
- The Lot is filled with coconut trees, sunrise facing east sunset at west.





Land Area to National Grid Corporation of the Philippines (NGCP)

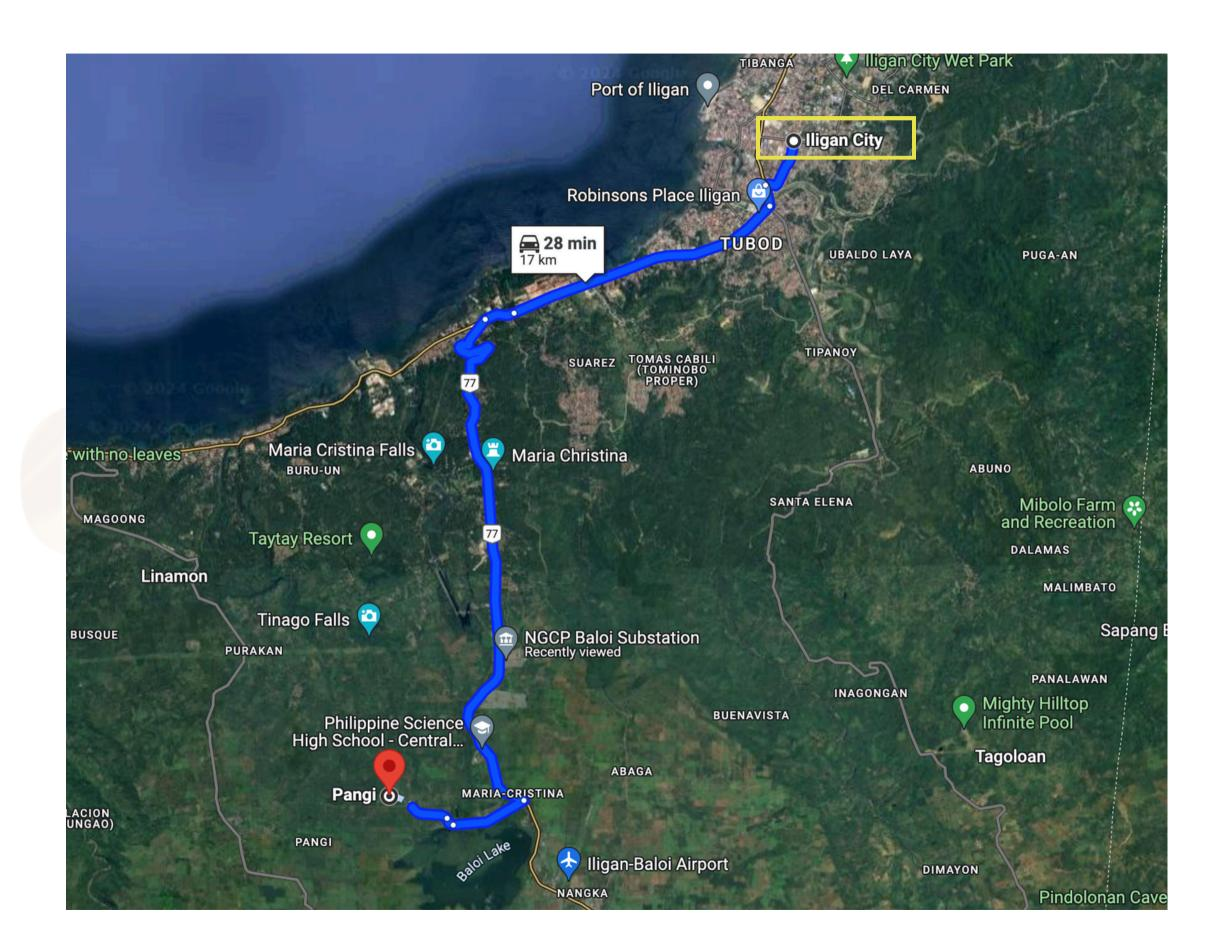
→ 5.7 km





Land Area to Iligan City

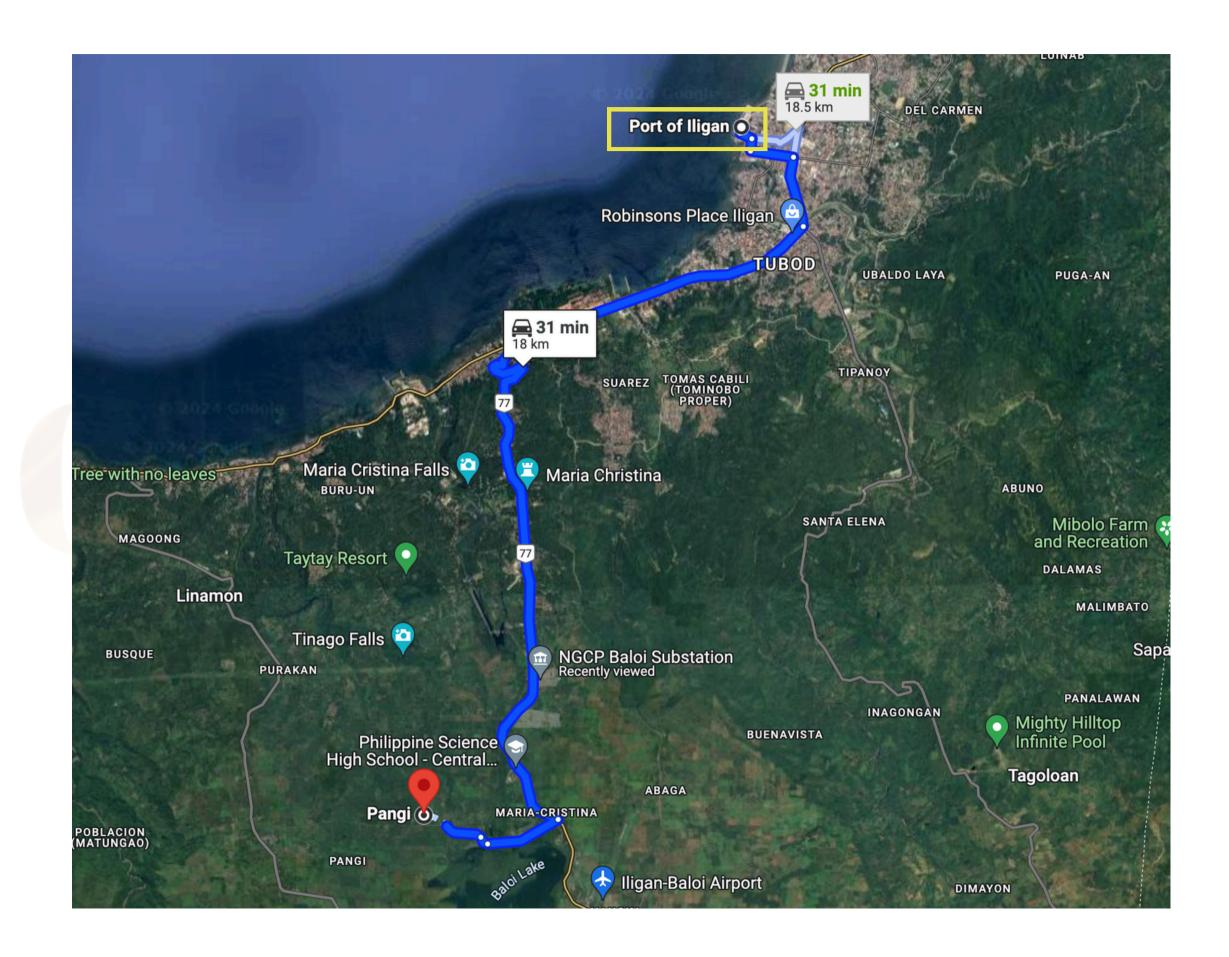
→ 11 km





Land Area to Port of Iligan

→ 18.5 km



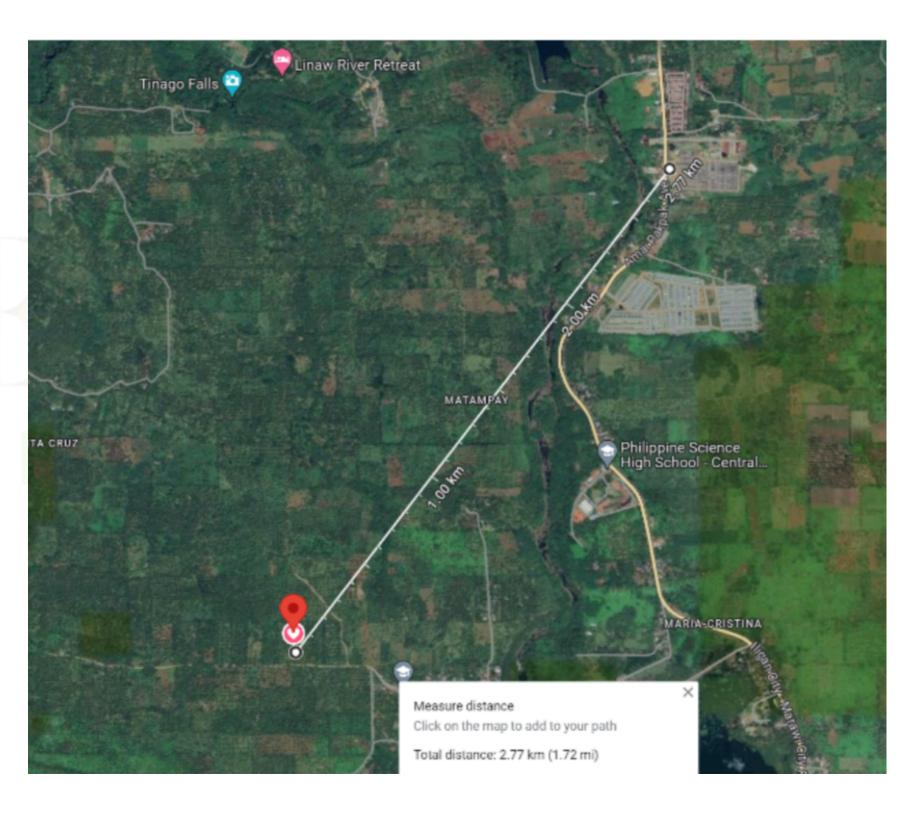


Site to Balo-i NGCP Substation 1KM-2.7KM

Land Area Coverage

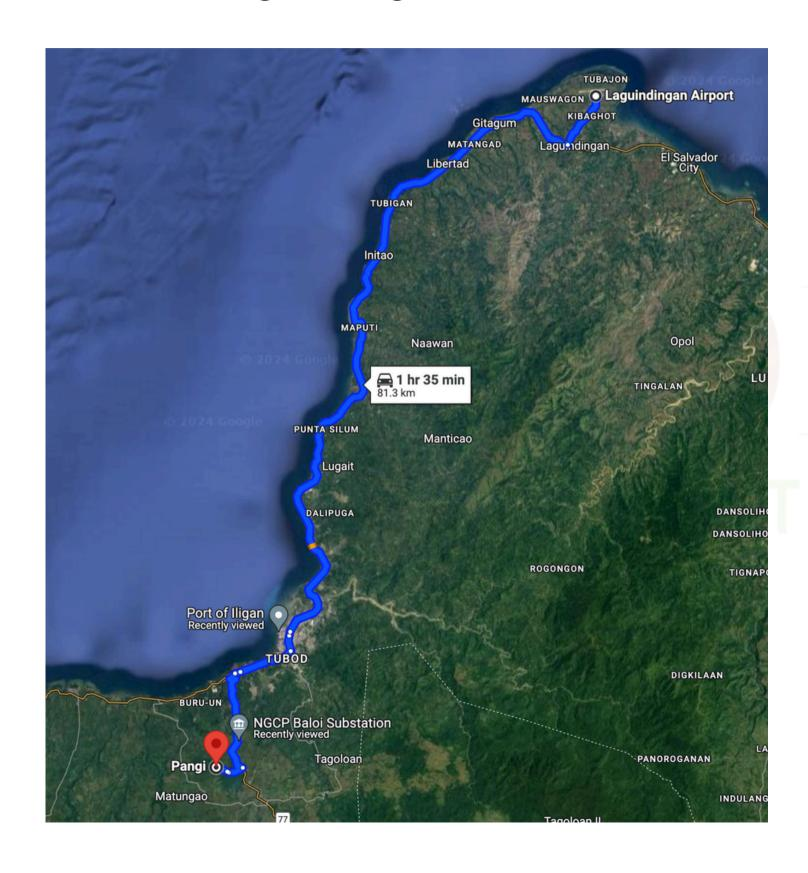
Philippine Science High School - Central... Measure distance Click on the map to add to your path Total distance: 3.68 km (2.29 mi)

NGCP Substation

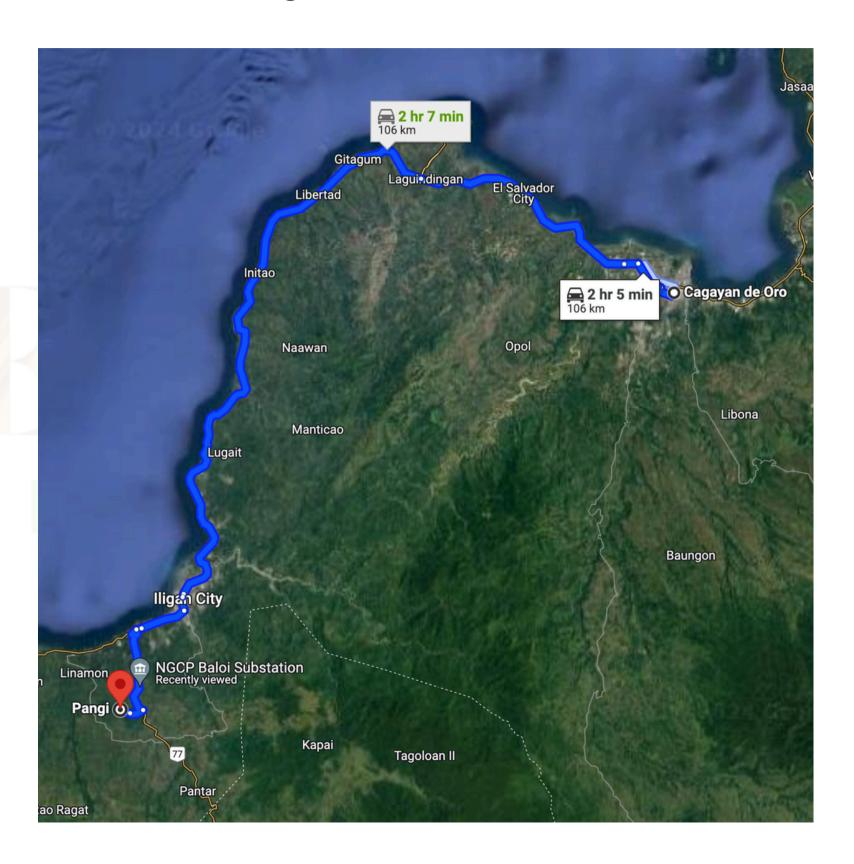




Site to Laguindingan Airport - 59 km



Site to Cagayan de Oro City - 62 km





NEAR ESTABLISHMENTS	Measurement	
Distance from National Power Corporation (NPC	7 kilometers	
Distance from NRC Iligan Corporation	22 kilometers	
Distance from the Market	7 kilometers	
Distance from POWER Source Company	24.9 kilometers	
Distance from PILMICO	25.4 kilometers	
Distance from seaport to area	20 kilometers	
Distance from Adventist Medical Center Hospital	18 kilometers	
Distance from Robinsons Mall	15 kilometers	



Important Documents



Documents of the property are ready and gathered by the TEAM,
 with the coordination of the Brgy. Captain.



PROVINCE : LANAO DEL NORTE MUNICIPALITY : MATUNGAO		D.O. No. Effectivity Date	029-2020 Oct. 20, 2020
BARANGAY : MATAMPAY*		Elicentry Date	041. 20, 2020
STREET NAME / SUBDIVISION	VICINITY	CLASSIFICATION	2ND REVISION ZV/SQ.M. (Final Revision)
MUNICIPAL / BARANGAY ROAD**	ALONG THE MUNICIPAL/I ROAD	CR	500
	_	RR	300
	_	1	400
	INTERIOR	CR	450
×		RR	250
		1	350
	ALONG THE ROAD	A1***	40
		A2***	35
		A3***	25
		A4***	40
		A5***	25
		A10***	22
		A14***	25
		A16***	30
		A20***	35
<u> </u>		A21***	40
	_	A23***	30 30
	_	A31*** A48***	30
	_	A50***	20
LL OTHER STREETS INTERIOR AI	100	35	
	_	A2	30
	_	A3	20
		Λ4	35
		A5	23
		A10	20
		A14	23
		A16	25
	/ -	A20	25
		A21	30
		A23	35
		A31	25
<u> </u>		A48	30
None	_	A50	18
Notes:	_		
Barangay from clustered barangays			
*** Formerly all other streets *** Newly identified classification			
Newly Identified classification			







Thank You.





